

# CITY OF WORCESTER

DEPARTMENT OF TRANSPORTATION AND MOBILITY

## PAVING PLAN FOR GROVE ST



### LEGEND

THIS IS A CONCEPT PLAN ONLY AND DID NOT INCLUDE FIELD SURVEY, UTILITY INFORMATION, OR RIGHT-OF-WAY RESEARCH. THE PROPOSED FEATURES ARE DEPICTED AS APPROXIMATE ONLY

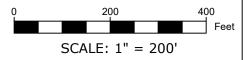
DRAWN BY

PSC

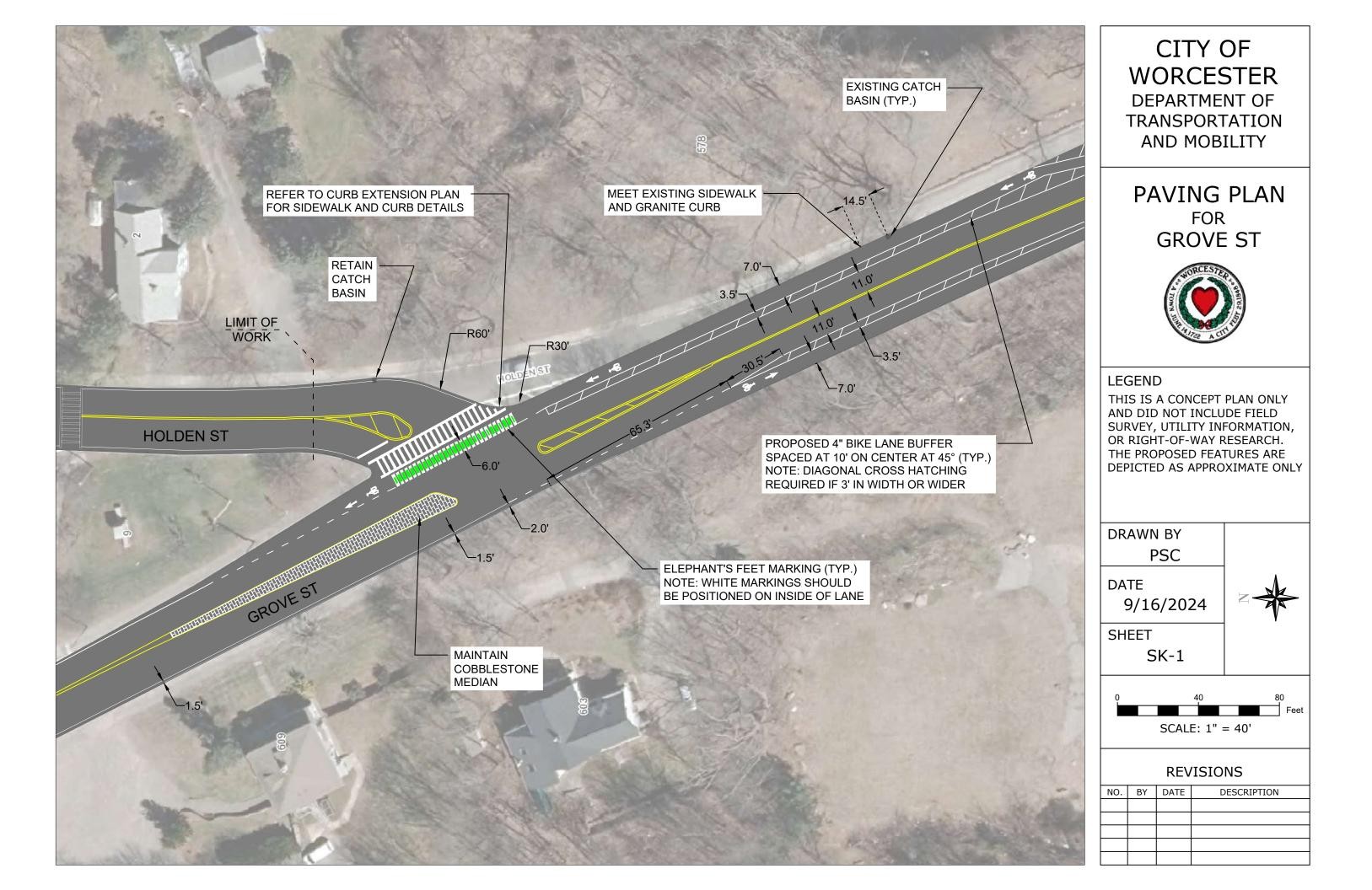
DATE 9/16/2024

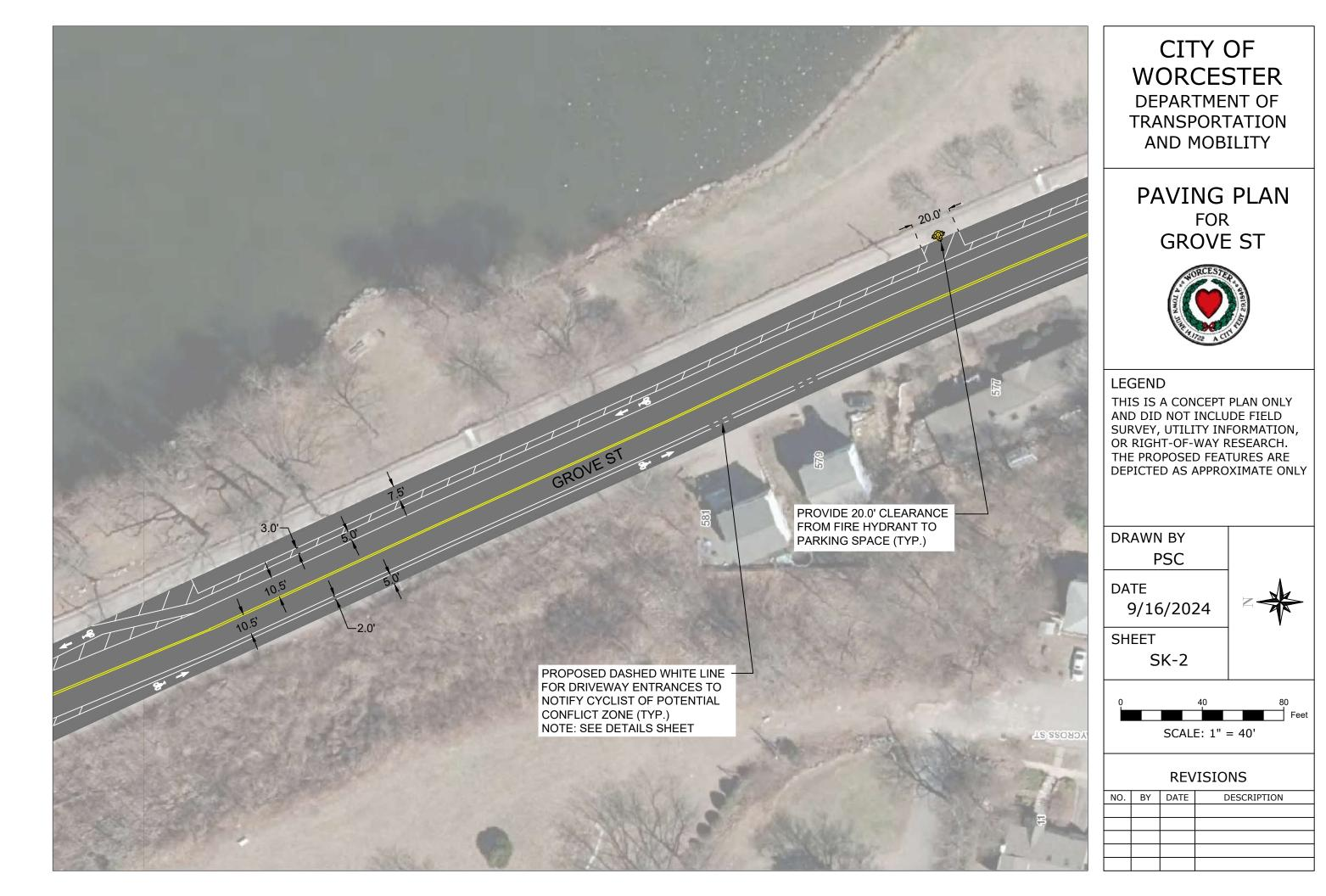


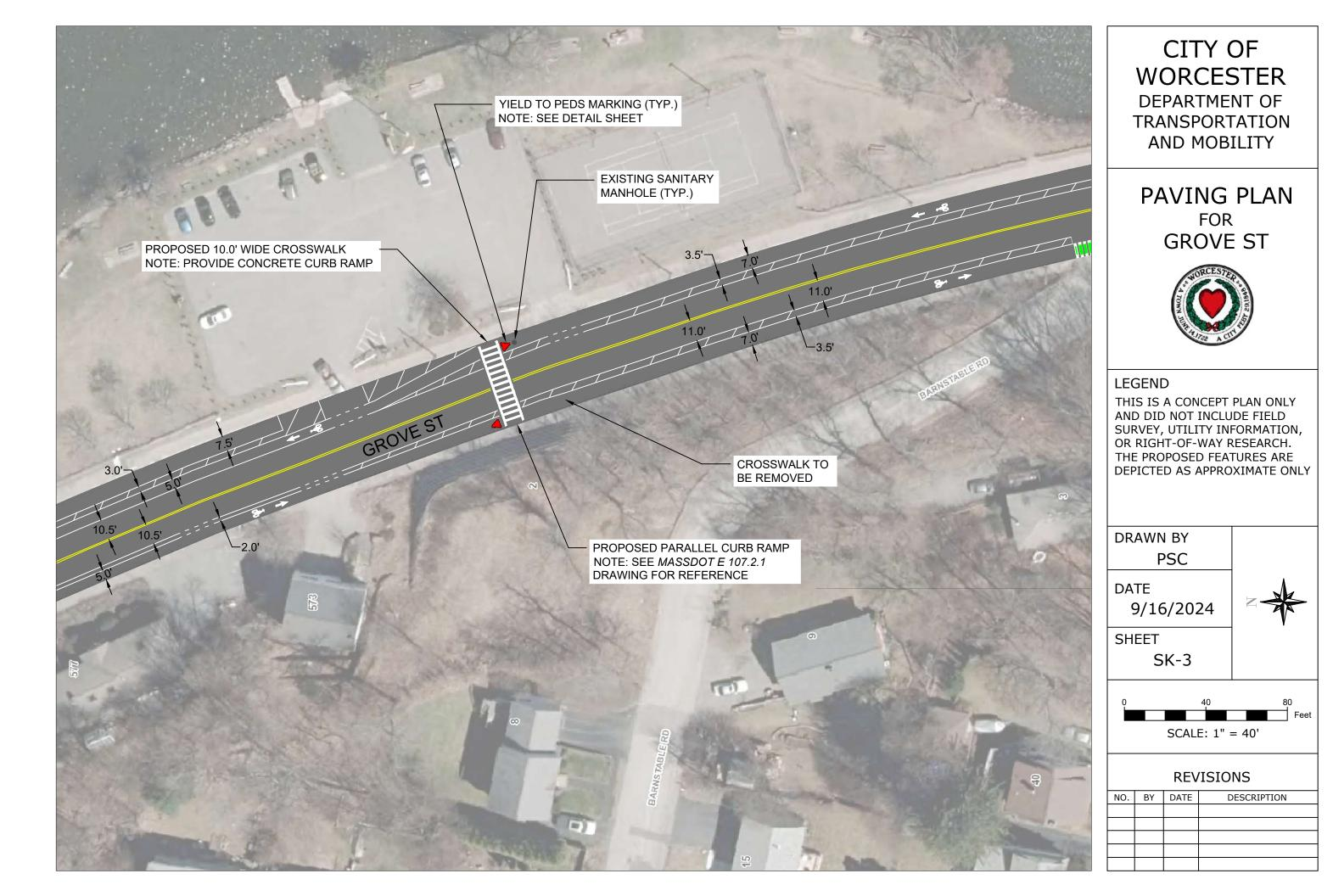
SHEET COVER

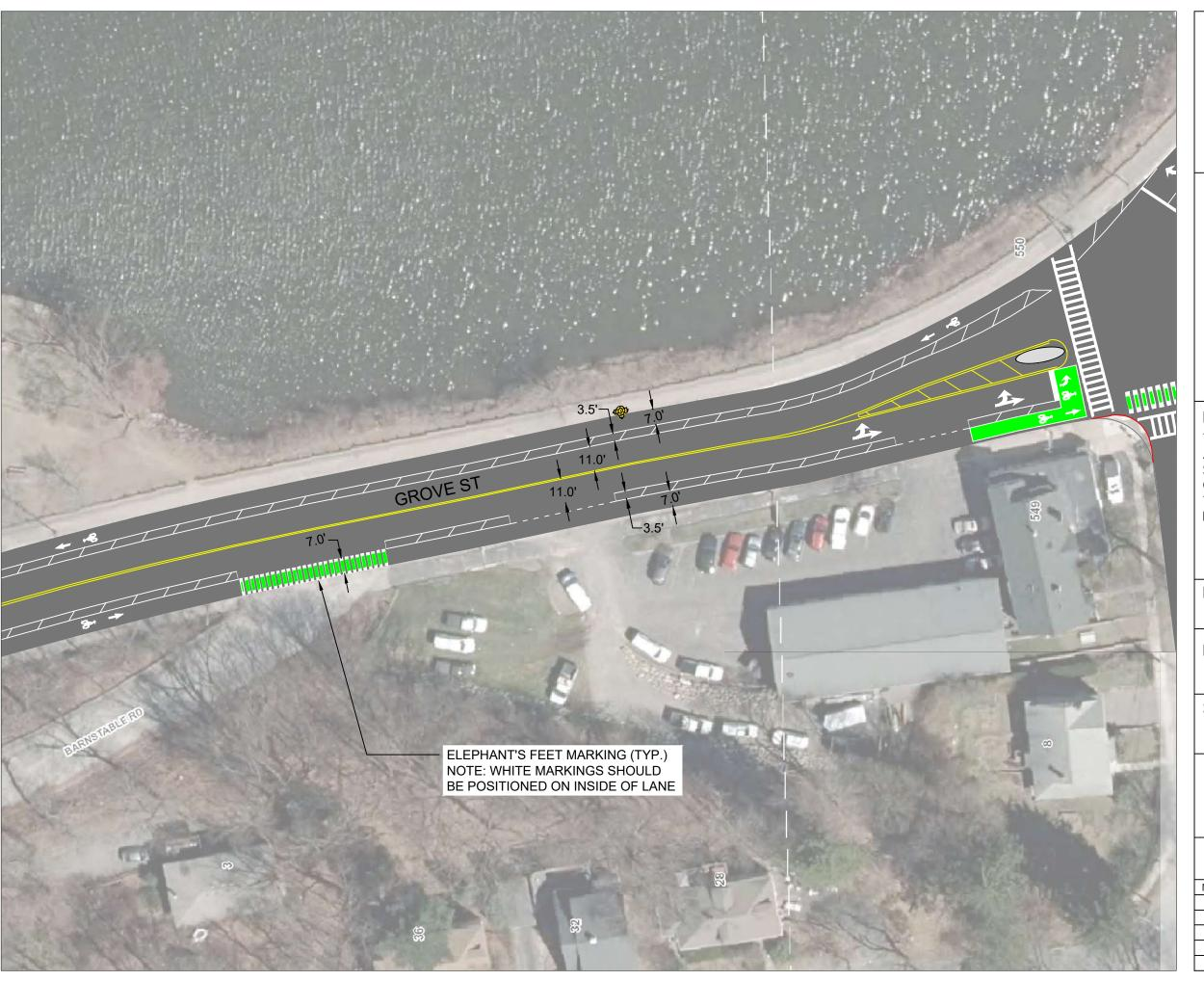


NO.	BY	DATE	DESCRIPTION









# CITY OF WORCESTER

DEPARTMENT OF TRANSPORTATION AND MOBILITY

## PAVING PLAN FOR GROVE ST



### LEGEND

THIS IS A CONCEPT PLAN ONLY AND DID NOT INCLUDE FIELD SURVEY, UTILITY INFORMATION, OR RIGHT-OF-WAY RESEARCH. THE PROPOSED FEATURES ARE DEPICTED AS APPROXIMATE ONLY

DRAWN BY

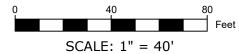
PSC

DATE

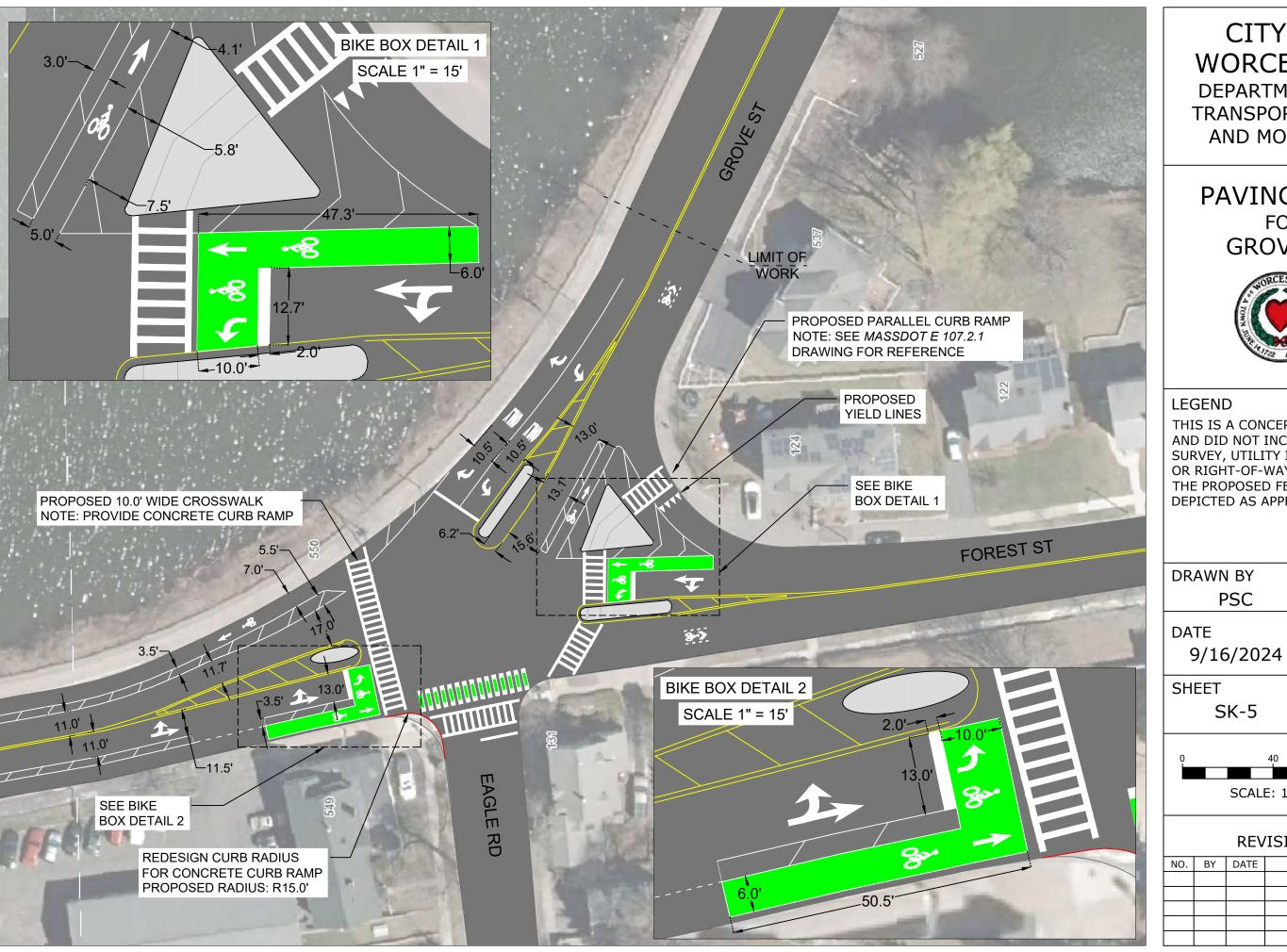
9/16/2024



SK-4



NO.	BY	DATE	DESCRIPTION



# CITY OF WORCESTER

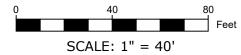
**DEPARTMENT OF TRANSPORTATION** AND MOBILITY

### **PAVING PLAN** FOR **GROVE ST**

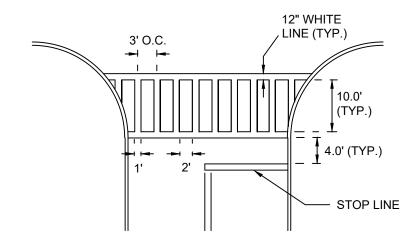


THIS IS A CONCEPT PLAN ONLY AND DID NOT INCLUDE FIELD SURVEY, UTILITY INFORMATION, OR RIGHT-OF-WAY RESEARCH. THE PROPOSED FEATURES ARE DEPICTED AS APPROXIMATE ONLY





NO.	BY	DATE	DESCRIPTION



NOTE 1: ALL 12" LINES SHALL BE APPLIED IN ONE APPLICATION, NO COMBINATION OF LINES (TWO - 6" LINES) WILL BE ACCEPTED.

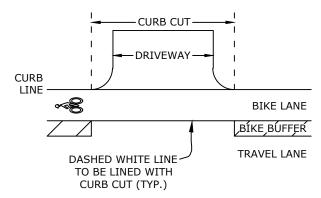
NOTE 2: LAYOUT OF CROSSWALKS SHALL BE APPROVED BY THE ENGINEER PRIOR TO APPLICATION.

NOTE 3: CROSSWALKS BARS SHALL BE PLACED OUTSIDE THE VEHICULAR PATH WHEREVER POSSIBLE.

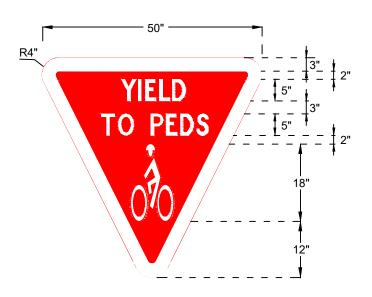
# CROSSWALK PAVEMENT MARKING (NOT TO SCALE)

#### GENERAL APPLICATION OF TRAFFIC PAINT OR THERMOPLASTIC MARKINGS:

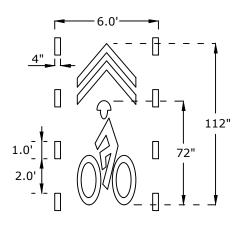
- ALL CENTERLINES, LANE LINES AND SKIP LINES SHALL HAVE A WITH OF SIX (6) INCHES TO SIX AND ONE-HALF (6-½) INCHES. ALL CROSSWALK LINES, STOP BARS AND DELINEATORS SHALL A WIDTH OF TWELVE (12) INCHES TO THIRTEEN (13) INCHES.
- ALL YELLOW GORE LINES SHALL HAVE A WIDTH OF TWELVE (12) TO THIRTEEN (13) INCHES.
- APPLICATION SHALL BE AT A RATE OF ONE (1) GALLON PER HUNDRED SQUARE FEET UNLESS OTHERWISE RECOMMENDED BY THE MANUFACTURER.
- BEADS MUST BE APPLIED IN ALLOWANCE WITH PRESENT STANDARDS OF THE COMMONWEALTH OF MASSACHUSETTS.
- PAINTING SHALL BE DONE ONLY IN SEASONABLE WEATHER CONDITIONS IN ACCORDANCE WITH THE MANUFACTURERS SPECIFICATIONS.
- IN THE EVENT PARKED VEHICLES ARE BLOCKING THE APPLICATION OF THE MARKINGS, THE CONTRACTOR WILL BE REQUIRED TO RETURN TO THE SITE TO COMPLETE THE MARKINGS.



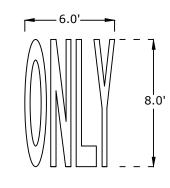
MARKING AT DRIVEWAYS
WITH BIKE BUFFER
(NOT TO SCALE)



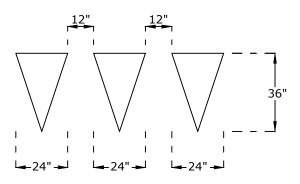
YIELD TO PEDS MARKING (NOT TO SCALE)



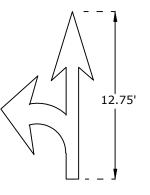
SHARED LANE MARKINGS (NOT TO SCALE)



ELONGATED LETTERS (NOT TO SCALE)



YIELD LINE (NOT TO SCALE)



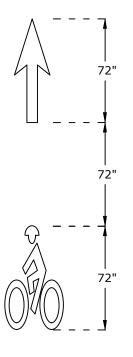
TURN AND THROUGH
LANE-USE ARROW
(NOT TO SCALE)



TURN LANE-USE

ARROW

(NOT TO SCALE)



HELMETED BICYCLIST SYMBOL (NOT TO SCALE)

# CITY OF WORCESTER

DEPARTMENT OF TRANSPORTATION AND MOBILITY

## PAVING PLAN FOR GROVE ST



#### **LEGEND**

THIS IS A CONCEPT PLAN ONLY AND DID NOT INCLUDE FIELD SURVEY, UTILITY INFORMATION, OR RIGHT-OF-WAY RESEARCH. THE PROPOSED FEATURES ARE DEPICTED AS APPROXIMATE ONLY

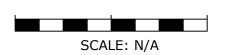
DRAWN BY PSC

DATE

9/16/2024



DETAILS



NO.	BY	DATE	DESCRIPTION